
ENVIRONMENTAL ISSUES OF KARELIA



Andreeva Tamara, PetrSU

The Republic of Karelia is a federal subject of Russia.








POPULATION: 643548.

TOTAL AREA IS 180 520 KM².

TIME ZONE – MOSCOW TIME
(UTC+4)



Petrozavodsk – Capital of Karelia



The Republic of Karelia is rich of minerals, there are 175 deposits of 24 different minerals: mica, quartz, feldspar, granite, diabase, marble.

Also there are gold, silver, diamonds, iron ore, titanium, uranium.

There are about 27,000 rivers in Karelia

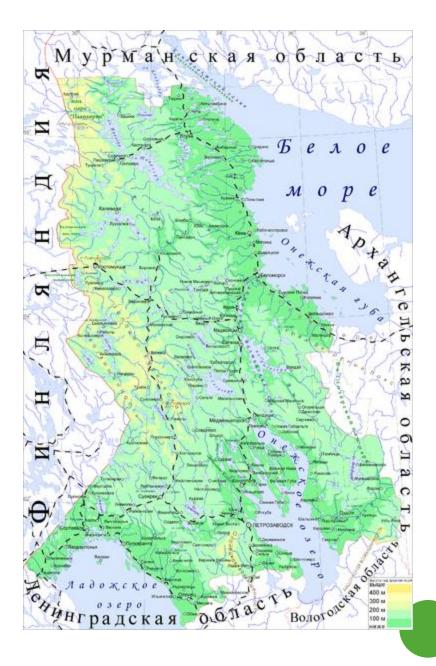
• the longest one is Suna (280 km) with the waterfall Kivach and with a nature reserve





ABOUT 60000 LAKES

•Ladoga and
Onega lakes
are the biggest
in Europe.




NATIONAL PARKS-MUSEUMS : KIZHI AND VALAAM



85% of Karelian area is composed of state forest stock. The total growing stock of timber recourses is 807 million m³.



A LEADING MANUFACTURE AND PRODUCER OF ELECTRIC AND THERMAL ENERGY IS TGK-1.




17 hydroelectrical plants with total capacity of 634 MWatt. They produce about 70% of all electricity produced in Republic. Also there are 4 thermoelectrical plants of paper manufactures with total capacity of 204 Mwatt

Paleozerskaya HES



AGREEMENT BETWEEN GASPROM COMPANY AND KARELIAN GOVERNMENT-ONEOF PETROZAVODSK CITY DISTRICT WAS CONNECTED TO NATURAL GAS.



The republic has a well **developed**Industrial base, there are steel, wood
And paper industry are dominated.

Onega Shipyard. Petrozavodsk



• Customers are Ukraine, Turkey, Estonia, Russia

Wartsila Hardware Plant. Wartsila

• Customers: Russia, Lithuania, England, finland, france, Sweden, Germany, hungary, Portugal, Austria, Estonia

KARELIAN PELLET / KARELSKY OKATYSH



Customers: Vologda, England, USA, China, Netherlands

OAO "KONDOPOGA"






Lyaskelsky Paper Mill



PETROZAVODSK MASH



ONEZHSKY TRACTOR PLANT



SEGEZHA PULP AND PAPER MILL

• Export: Australia, Europe, India, UAE, Korea, USA, Tunis

PULP MILL "PITKYARANTA"



Nadvoitsky aluminum plant



ZAO "VARYAG" AND VERF "POLAR ODISSEY"





Dairy Plant "Slavmo"



KARELIAN MEAT PLANT





TRANSPORT

- The length of public roads is 7822 km
- In the Republic of Karelia there is the section of the federal highway"Kola", the length is 969 kilometers
- Petrozavodsk -Moscow is 1010 km,
- Petrozavodsk -Saint-Petersburg is 412 km.
- to get Finnish boarder is 350 km.

- Bus city network connection consists of 29 directions
- Trolleybus system consists of 8 different directions.



AIRPORT BESOVEC



WATER CONNECTION



RAILWAY TRANSPORT

It's 2,800 kilometers of railway tracks, about 15,000 highly skilled workers, 4 branch of the October Railway (Murmansk, Petrozavodsk, Volhovstroevskoe, St. Petersburg) and Arkhangelsk branch of the Northern Railway.

AGRICULTURE

- Agricultural area is 219,000 hectares
- Agriculture is represented by such industries as livestock (mainly dairy and beef cattle), pig, trout, poultry, fur farming, crop production. Fodder crops are grown.

Tourism

• Suoeki - Shuya on catamarans



WINTER ACTIVITIES





MARCIALNYE VODY



WASTE MANAGEMENT





NEGLECTED DOGS



ECOLOGICAL PROBLEMS OF THE LAKE LADOGA



ONEGA ENVIRONMENTAL PROBLEMS



Ships and motor boats (about 8000 units) bring oil pollution at the level of about 830 tonnes per navigation year, as well as phenols (0.5 tonnes), lead (0.1 tonnes) and oxides of sulfur, nitrogen, and carbon.

Thank you for attention!